



DAFNI—powered Digital Twin of Sheffield Traffic

Dr. Cristian Genes Prof. Daniel Coca





Project Aims



- Implement on DAFNI a data-driven model for real-time forecasting of urban traffic to evaluate the platform's capabilities for DT development
- Inform on new functionalities required for full-scale DTs
- Build the foundation for a Traffic DT in Sheffield
 - Create a digital replica of Sheffield's traffic and identify areas where congestion will occur



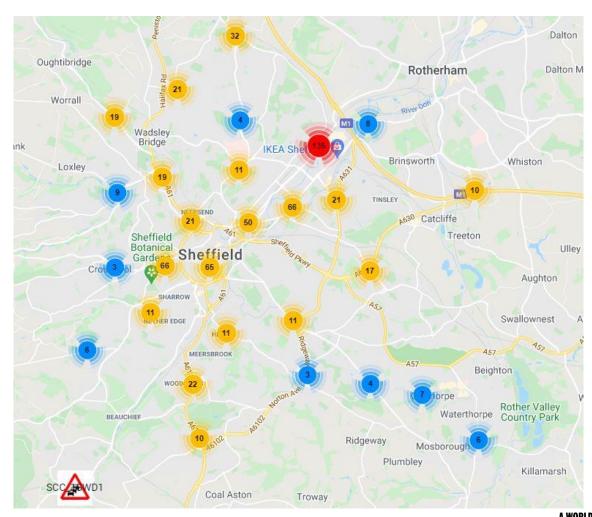


Traffic Sensor Network in Sheffield



Traffic data:

- 640 sensors that report traffic flow (no. of cars/min)
- Time resolution: 5 minutes
- Data harvested since Sept. 2019
- Available through an API call from the Sheffield Urban Observatory (SUO)
- Pre-processing:
 - Missing data and outlier detection checks
 - Smoothing with 20 minutes moving average window

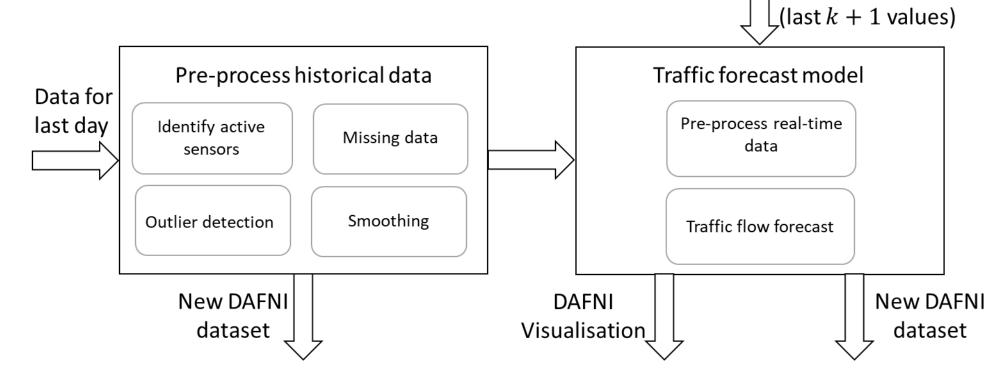




Data



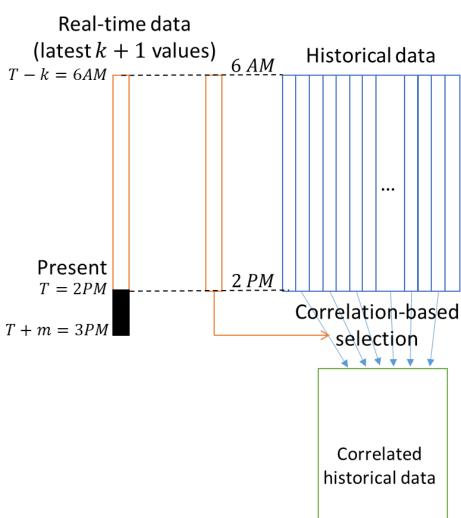
- Data is stored in a matrix format such that each column contains traffic flow values for a particular day and a particular sensor
- Pre-processing model updates the dataset every day Real-time data

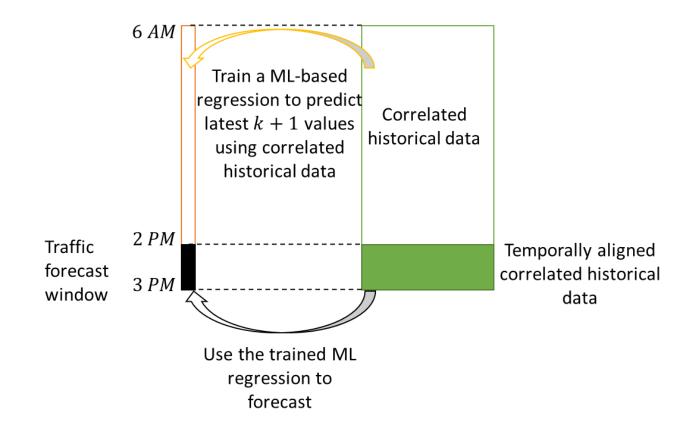




Traffic Forecast Model









Traffic Forecast Model



- Benchmarked performance and computational time for: Support Vector Regression (SVR), Gaussian Processes Regression (GPR), Long short-term memory (LSTM) and matrix completion-based algorithm (BSVT)
- GPR gives best performance and lowest computational time (1.2 seconds per sensor)
- DAFNI has the computational power to scale this up by running parallel sessions
 of the model for all the traffic sensors

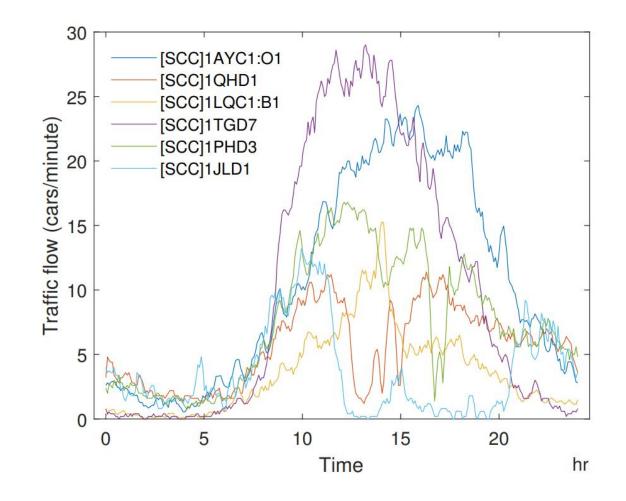




Forecast Performance



Mean Relative Error over 24-hours		
Sensor id	5 min ahead	15 min ahead
[SCC]1AYC1:O1	7.4%	15.2%
[SCC]1QHD1	13.6%	28%
[SCC]1LQC1:B1	13.9%	24.5%
[SCC]1TGD7	13.2%	28.1%
[SCC]1PHD3	11.2%	20.8%

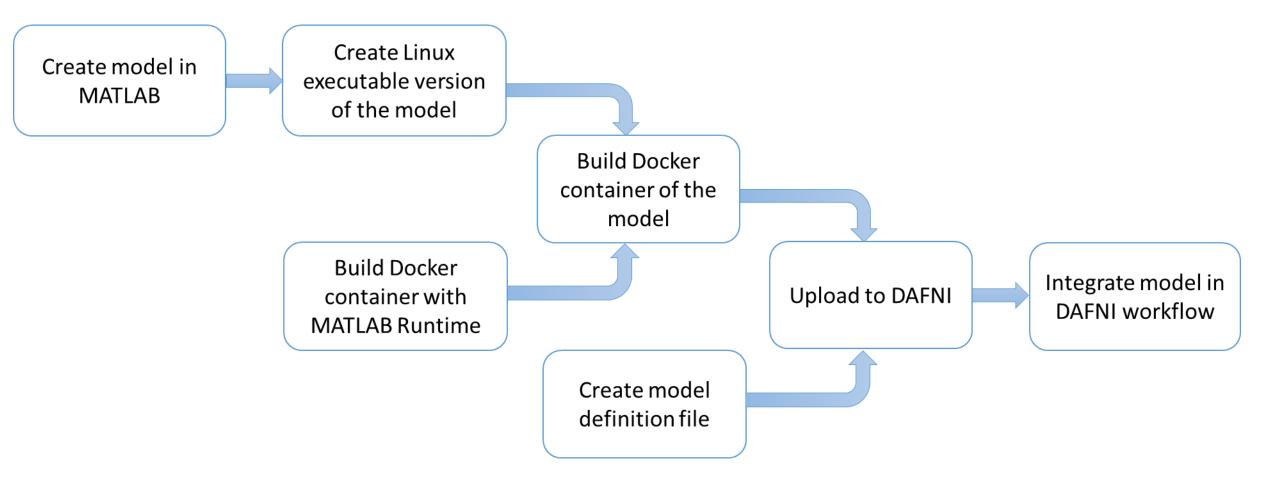






Model Upload on DAFNI

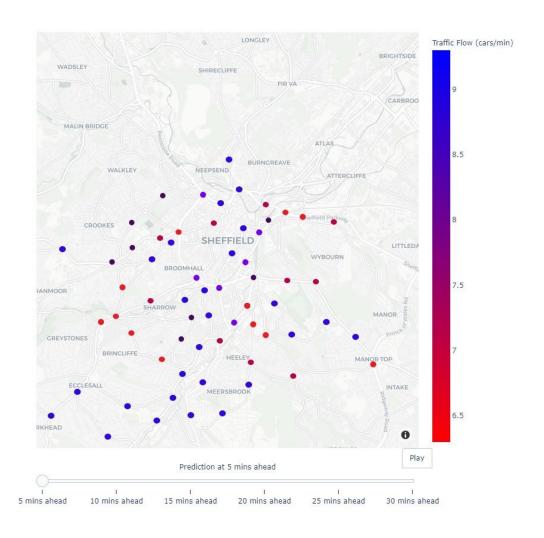






Visualisation









Future Work



- Scale up the model to calculate predictions (in parallel) for multiple sensors
- Automatically update the pre-processed historical dataset
- Add new types of data (occupancy)
- Integrate the DT in a real-time GUI
 - Update predictions as new data becomes available
 - Focus on regions of interest
 - Create custom output datasets based on user's needs
- Close the loop through interventions (adjust traffic light timing) in areas where congestion is predicted to happen





Acknowledgements



- DAFNI for funding the championship project
- DAFNI technical team, Rose and Tom
- Patricio from Sheffield Urban Observatory

