



DAFNI–powered Digital Twin of Sheffield Traffic

Dr. Cristian Genes Prof. Daniel Coca









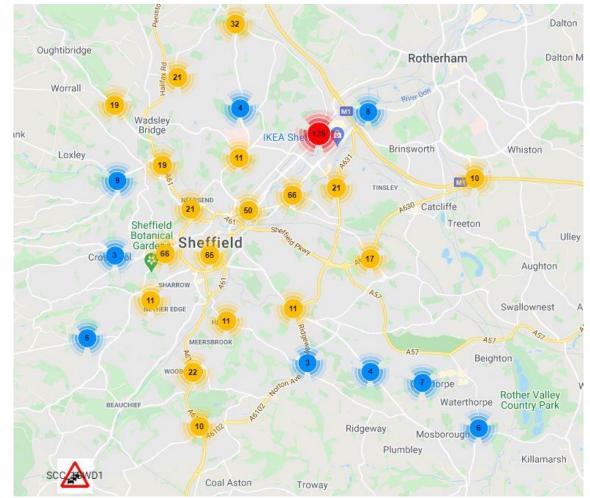
- Implement on DAFNI a data-driven model for real-time forecasting of urban traffic to evaluate the platform's capabilities for DT development
- Inform on new functionalities required for full-scale DTs
- Build the foundation for a Traffic DT in Sheffield
 - Create a digital replica of Sheffield's traffic and identify areas where congestion
 will occur





Traffic Sensor Network in Sheffield

- Traffic data:
 - 640 sensors that report traffic flow (no. of cars/min)
 - Time resolution: 5 minutes
 - Data harvested since Sept. 2019
- Available through an API call from the Sheffield Urban Observatory (SUO)
- Pre-processing:
 - Missing data and outlier detection checks
 - Smoothing with 20 minutes moving average window







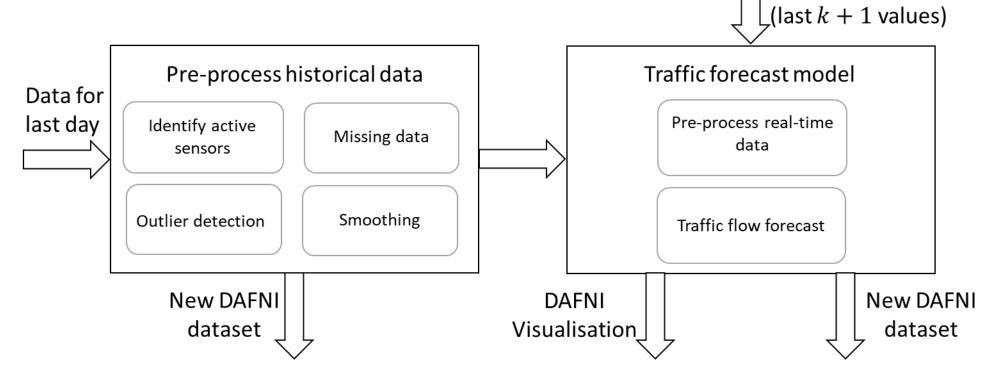




WORLD

Real-time data

- Data is stored in a matrix format such that each column contains traffic flow values for a particular day and a particular sensor
- Pre-processing model updates the dataset every day

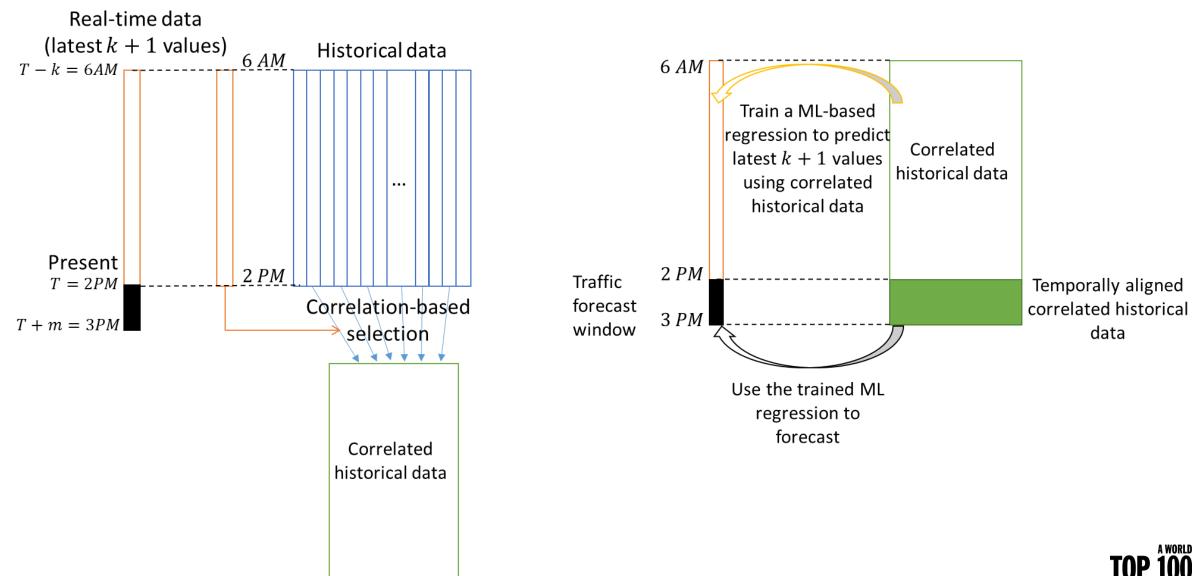






Traffic Forecast Model







Traffic Forecast Model



- Benchmarked performance and computational time for: Support Vector Regression (SVR), Gaussian Processes Regression (GPR), Long short-term memory (LSTM) and matrix completion-based algorithm (BSVT)
- GPR gives best performance and lowest computational time (1.2 seconds per sensor)
- DAFNI has the computational power to scale this up by running parallel sessions of the model for all the traffic sensors

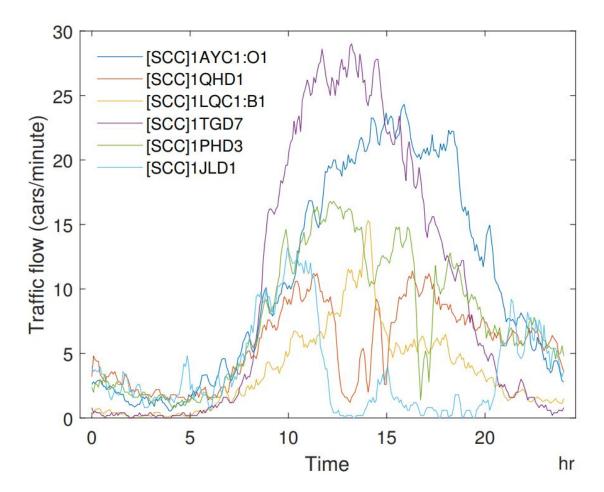




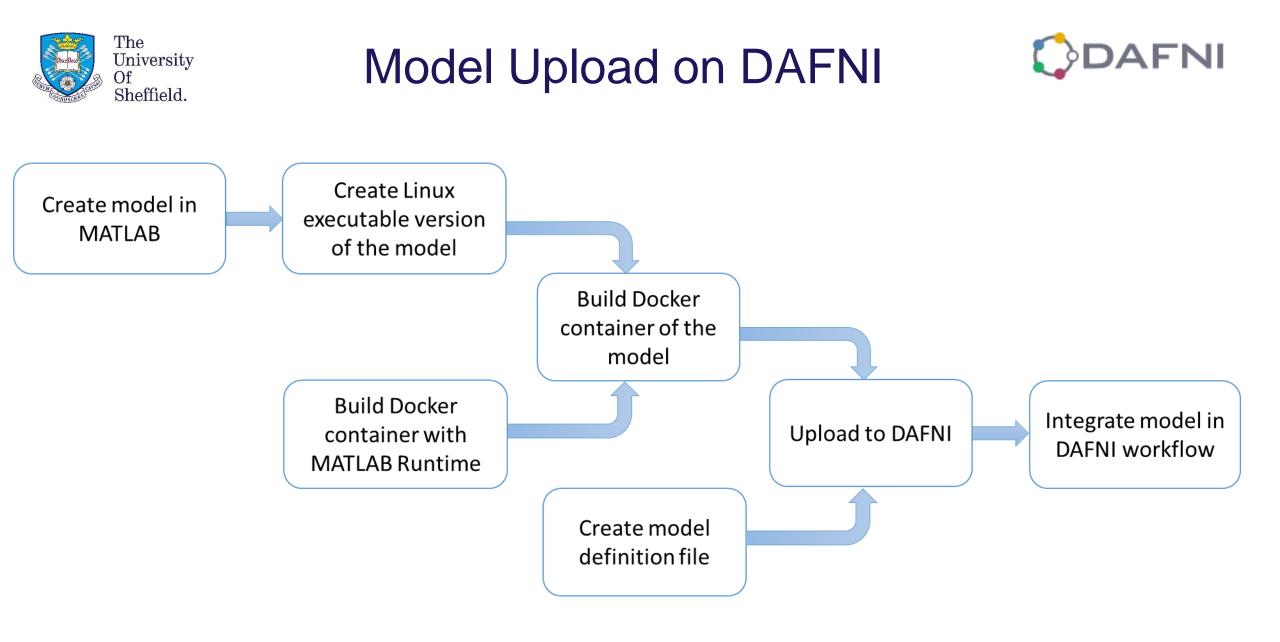
Forecast Performance



Mean Relative Error over 24-hours	
5 min ahead	15 min ahead
7.4%	15.2%
13.6%	28%
13.9%	24.5%
13.2%	28.1%
11.2%	20.8%
	5 min ahead 7.4% 13.6% 13.9% 13.2%





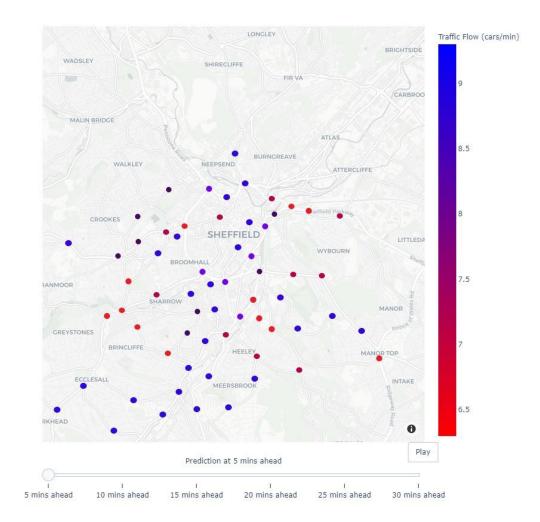






Visualisation









Future Work



- Scale up the model to calculate predictions (in parallel) for multiple sensors
- Automatically update the pre-processed historical dataset
- Add new types of data (occupancy)
- Integrate the DT in a real-time GUI
 - Update predictions as new data becomes available
 - Focus on regions of interest
 - Create custom output datasets based on user's needs
- Close the loop through interventions (adjust traffic light timing) in areas where congestion is predicted to happen









- DAFNI for funding the championship project
- DAFNI technical team, Rose and Tom
- Patricio from Sheffield Urban Observatory

