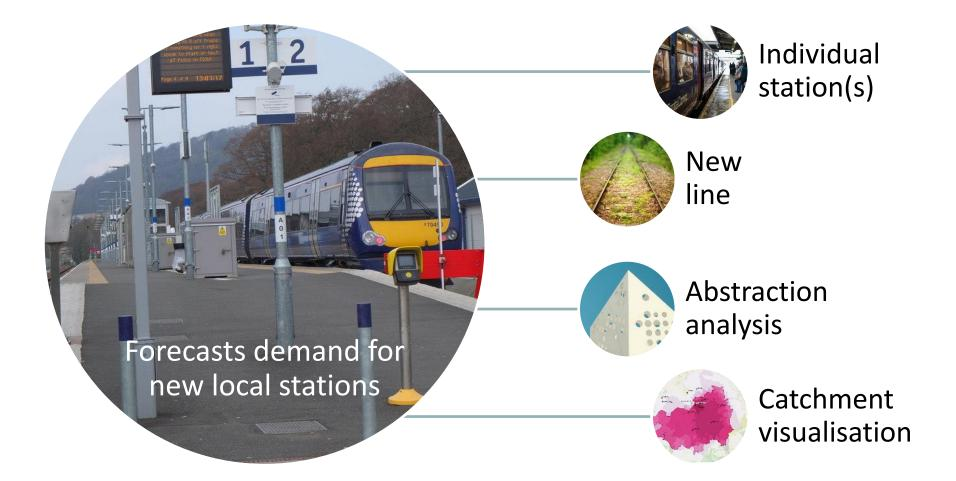


An automated demand forecasting model for new railway stations

DAFNI for transport research: 24 March 2021

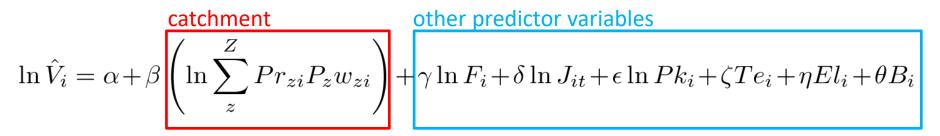
Dr Marcus Young Transportation Research Group

What does the model do?

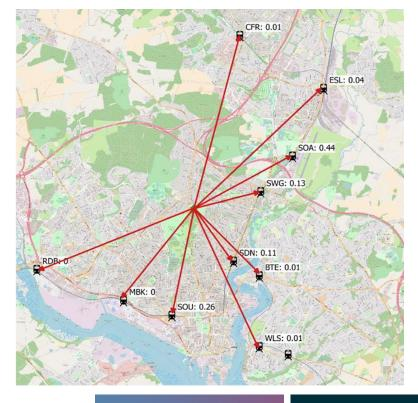




A national trip end model with probability-based catchments



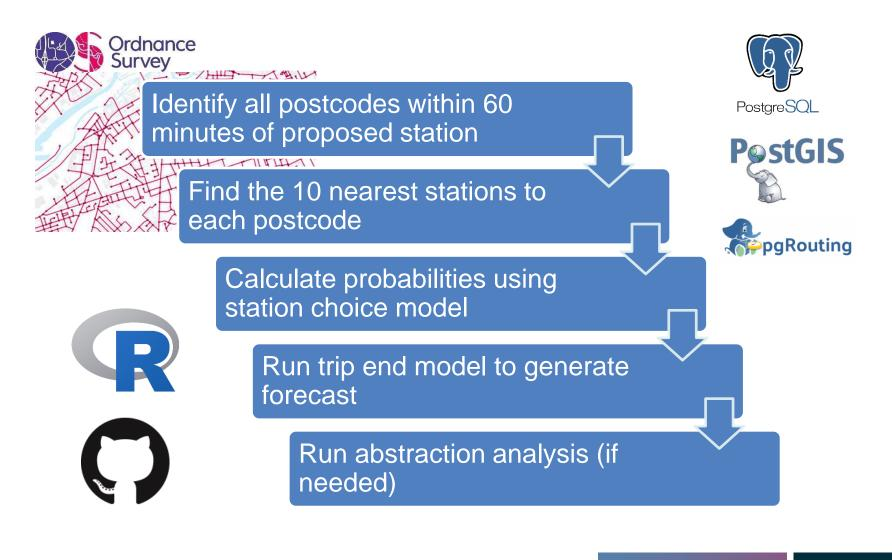
- V annual trips
- Pr probability of station being chosen
- P population
- w decay function
- Z postcodes with station *i* in choice set
- z postcode
- F service frequency
- J jobs (within approx. 0.5 mile)
- Pk parking spaces
- B travelcard boundary (y/n)
- Te terminus station (y/n)
- El served by electric trains (y/n)



DAFN

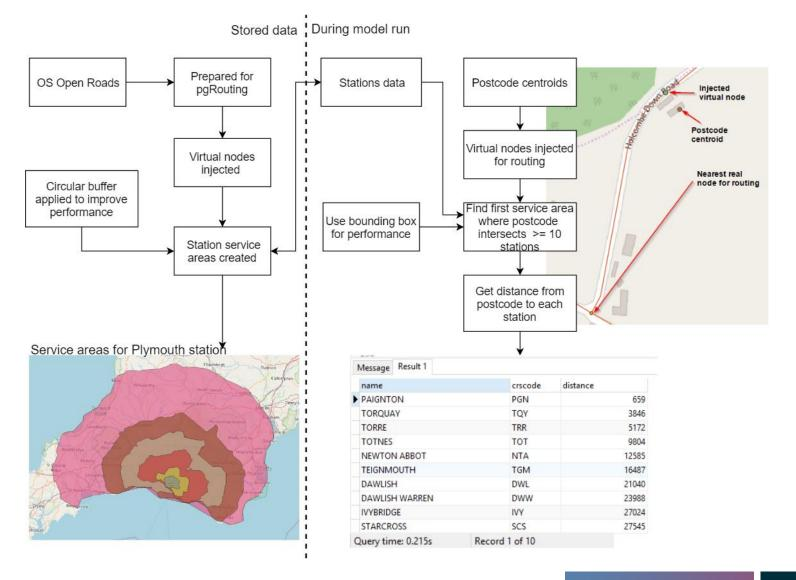
Southamr

Utilises open source tools and data



Southamptor

Generating choice sets – intensive compute



Southampton

DAFNI - step change in model run times



Each job runs in a separate container (virtualised OS)





Up to 30 cores per container

< 5 minutes for a single station forecast







Web app - job creation

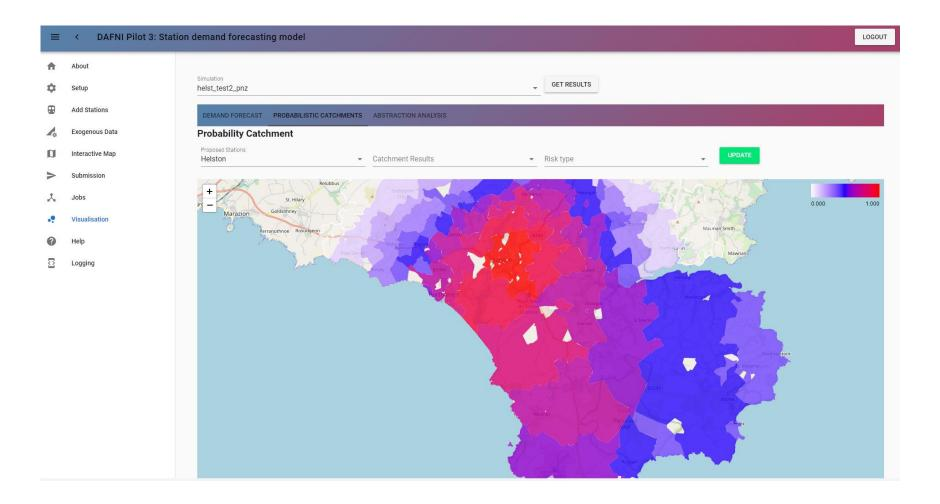
≡	< DAFNI Pilot 3: Sta	ion demand forecasting model			LOGOUT			
A	About							
¢	Setup	ID HNW1	Parking spaces 100	Yes	•			
	Add Stations	Name Honiton West	Frequency 100	Ticket machine Yes	_			
	Exogenous Data		100	Bus interchange				
	Interactive Map	Region South West	Frequency group	 Yes 	·			
>	Submission	Station Easting Northing NGR 분3333	EDIT NGR ON MAP	Terminal station Yes	.			
۴.,	Jobs	6 digit code Access Easting Northing		Electric services				
•	Visualisation		÷	Yes				
?	Help	Category E	¥	Travelcard boundary Yes	•			
0	Logging	Model abstraction for these stations TR enter the crscode	_	ADD RESET				
		For 'in isolation mode only: If sensitivity analysis is required for service requency or car parking spaces then simply create a new station entry with these fields amended as appropriate. The ID must be unique, but if you use the same name then the model results will be grouped together for this station and processing will be faster as unnecessary duplicate analysis will be avoided. If two or more entries have an identical name they can only differ in the values of the frequency, parking spaces and/or frequency group fields. Remember to define different frequency groups as appropriate for the additional entries.						
		ID ↑ Name Region Station NGR Access M	NGR Frequency Frequency group Parking spaces	Ticket Machine Bus Interchange CCTV	Terminal Elect			
No data available		No data available						
				Rows per page: 5 💌	- < >			
		Includes input verification	n					
					Southampto			

Web app – job management

errard Close Jerrard	Name: EX1420B Population: 86		ve Job submission	You may up	E_FLIGHT CHECKS	figuration file. If you do so any settings c
	Station Deman		helst_test2_pnz			
DELETE					INFO	ERROR
Select Job Information	Status	Submission Date	End Date		2010.05.20.10/22/12	
sa_test	Processed	2019-05-30T15:16:53.249491	2019-05-30T15:45:43.979131		2019-05-30 18:33:13 model finished 2019-05-30 18:33:13	
Station Demand Test	- new queue Processed	2019-05-30T16:41:32.050020	2019-05-30T16:44:06.091456		tidying up 2019-05-30 18:33:12	
helst_test2	pnz Processed	2019-05-30T18:25:16.597586	2019-05-30T18:33:14.997332			ment where at_risk = 'PNZ' and proposed = 'H
		Rows per page: 5 👻	1-3 of 3 < >	/	Getting probability weight 2019-05-30 18:33:11 Making frequency group a 2019-05-30 18:33:11	ted population for: PNZ, from: probability_pnz adjustment for: HYL
			Making frequency group a 2019-05-30 18:33:11	adjustment for: PNZ		
Job			Displaying log		Creating probability table: job_24_ofbpc.probability_pnz_after_abs_hel 2019-05-30 18:33:11	
managemer	nt		file		max choiceset size: 10	

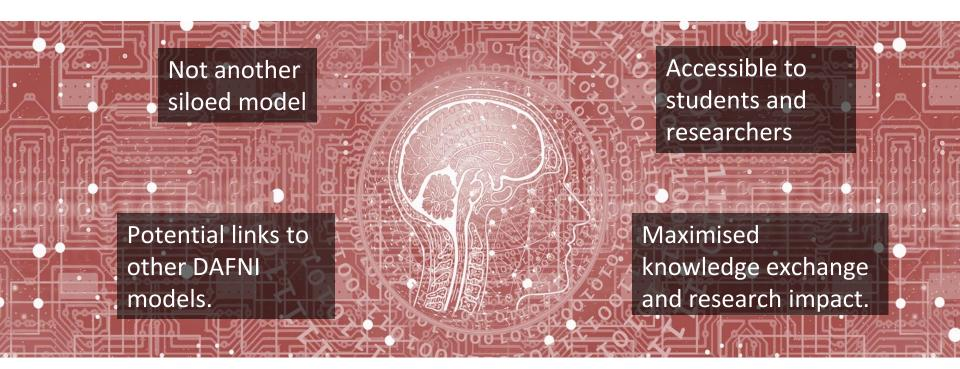
Southampton

Web app - visualisation





DAFNI has enabled rapid and effective sharing of the model



Video demonstration: <u>https://www.youtube.com/watch?v=qoCmY5lilWg</u>





An automated demand forecasting model for new railway stations

DAFNI for transport research: 24 March 2021

Dr Marcus Young Transportation Research Group